# An Electronic Archive for Animal Intrution Detection and Alert System Using Wireless Sensor Network

Dr. R.Latha<sup>1</sup>, VENKATESH PRABU<sup>2</sup>

1 Associate profosser, PRIST University, Department of Computer Science and Engineering. 2 UG student, Department of Computer science and Engineering, PRIST University

**Abstract:** The main objective of this paper is to propose a wireless sensor technology for Animal Intrustion Detection System which can enable the Rural Agriculture community to replace some of the old methodologies. In this paper, the sensor motes have several external sensors to sense the intruded objects. Based on the distance of the intruded objects, sensor mote triggers the alert system. Once the object is sensed then system is switched on and the sensed object is captured by sensor and it is sent to the base station and in turn base station intimates the agricultural society about the intrusion via SMS using GSM modem. Obtaining the detail in the mobile the user can selects the necessary precautionary steps needed for avoiding the damage caused by the intruded object . In order to overcome the lack of information and technical support and to increase the monitoring capability, a development of electronic archive for Animal Intrusion Detection and Alert system using WSN is proposed to provide a helping hand to Agricultuist in real-time monitoring, achieving perfect Detecting and Alert enability and thus utilising reduced amount of energy. Thus a Perfect control on detection and alert information to Agriculturist society is done as a result of this paper using wireless sensor network.

Key words: Wireless Sensor Networks, vaccine storage, monitoring Mote

### INTRODUCTION

Modern networked business environments require a high level of security to ensure safe and trusted communication of information between various organizations. An intrusion detection system acts as an adaptable safeguard technology for system security after traditional technologies fail

Our Agricultuist worldwide needs some innovation in the field of detection and alerting in minimising the intrusion. This can be achieved through modern technologies which assist computing, communication and control within devices.WSN suit for this purpose. Wireless sensor networks (WSN) technologies have become a backbone for modern monitoring system[1]. WSN in monitoring helps in distributed data collection, monitoring in critical environments and diminishing cost and assisting distributors in real time data gathering.

This paper presents the preliminary design on the development of WSN for Intrusion Detection and Alerting application. The proposed WSN system will be able to communicate each other with lower power consumption in order to deliver their real data collected to the farmer's mobile via GSM technology. **Requirements of Wsn Based Monitoring:** According to paper [2-4], research on the security Alert system are becoming increasingly concentrated on monitoring and controlling the entire ....greenhouse yielding process. The requirements in the aspect of WSN based crop monitoring system functions can be mainly summarized as the following points:

Hardware – sensors, actuators, connectors, interface boards, input and display panels, routers, computers, generators, transformers, etc.

Software - communication, data filter and fusion,

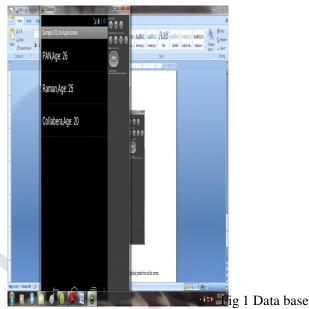
**System Requirement and Architecture:** The requirements that adopting a WSN are expected to satisfy in effective detecting and Alerting system level issues (i.e., unattended operation, maximum network life time, adaptability or even functionality and protocol self-reconfigurability) and final user needs (i.e., communication reliability and ro

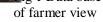
1

friendliness, versatile and powerful graphical user interfaces). The system, shown in Fig. 1, comprises an overall self-organizing mesh WSN with sensing capabilities, a Gateway, which gathers data and provides information to the final user capable of monitoring and interacting with the instrumented environment.

The storage system using Wireless Sensor Network (WSN) is a kind of an autonomous solution to enhance the environmental monitoring technology. Therefore in this project we would like to propose a wireless sensor system that will communicate each other with lower power consumption. This is served with the help of Micaz motes from crossbow technologies. The architecture then to be implemented in the sensor nodes will construct a wireless networking data collection likely to replace the conventional manually data collection system. A general Micaz mote with MDA300 data acquisition board has standard measurement parameters sensors such as ambient air temperature and humidity and also has external atmospheric pressure sensors all to be integrated in all nodes. All the deployed nodes will collect the parameters and report to the central co-ordinator /sink. The coordinator will coordinate the data collection. The individual nodes based on the sensor content attached to it will excite the storage in that particular region. Meanwhile the sensor value will be reported to the central coordinator and then the temperature value is reported to the using SMS system via GSM modem distributors intimating him to storage system the particular region. There by we can conserve power and using this project [5].

**Hardware Design:** Focusing on an end-to-end system architecture, every constitutive element in WSN has to be selected according to application requirements and scenario issues, especially regarding the hardware platform.Resistance and temperature maintain a linear relationship when soil water content ranges from 0 to 2 bars. The resistance measurement was normalized to degrees C by





**Radio Platform:** The radio platform used here is MPR2400CA which is based on the AtmelATmega128L.The ATmega128L is a low-power microcontroller which runs MoteWorks from its internal flash. A single processor board (MPR2400) can be configured to run sensor application / processing and the network/radio communications stack simultaneously.

**Data Acquisition Board:** In order to manage different kinds of sensors, a compliant data acquisition board were adopted namely MDA300CA which is an extremely versatile data acquisition board that also includes an onboard temperature/ humidity sensor.

**Sensor Node:** Each sensor node consists of 2.4GHz MICAz mote, MDA300CA [5] data acquisition board, Irrometer Soil moisture sensor, atmospheric pressure sensor MPX4115A, leaf wetness sensor. The Tiny Operative System (TinyOS) running on this platform ensures full control of mote communication capabilities to attain optimized power management [6-7].



Fig.2: Sensor

**Sink Node:** The Sensor –System interface is supported by MIB510 which allows aggregation of sensor network data on a PC as well as other standard computer platforms. A MICAz node can function as a base station when mated to the MIB510 serial interface board. In addition to data transfer, the MIB510 also provides an RS-232 serial programming interface. The overall node stack architecture at the base station is shown in Fig. 3.

The terminal is a single board computer developed for data displaying and delivering. There are two important reasons that a data terminal is designed in the monitoring network for greenhouse application. The first reason is that we have to view the current environmental parameters while daily management. Another reason is that agricultural facilities are always far from the farm office where the central PC using for data logging and processing is located. It is necessary for the sink node to realize long distance data transmission.

Wireless Rf and Networking: XMesh is a full featured multi-hop, ad-hoc, mesh networking protocol developed by Crossbow for wireless networks. In the XMesh routing algorithm [6], the cost metric is one that minimizes the total number of transmissions in delivering a packet over multiple hops to a destination and is termed the Minimum Transmission (MT) cost metric. The multi-hop network is initially formed when motes broadcast periodic beacon messages to all other motes within radio range. When the beacon messages are sent, they contain a cost value, which indicate to other motes the energy required to transmit a message to the base station. Higher cost indicates more energy required to make the transmission. The purpose of the cost metrics to minimize the total cost it takes to transmit to the base station mote (i.e. node zero). Each node in the mesh network will broadcast its cost value which is derived later in this section. The beacon message includes the number of hops to send a message to the base station mote and a packet sequence number. The packet sequence number is a 16 bit integer and is incremented every time a message is transmitted from the base station mote or other motes. The beacon message also contains a neighbourhood list (NL) [5]. The NL contains information about all other motes in the vicinity that the mote or base station mote can hear. The NL information has two parts:

- \* The ID of the neighbourhood mote (NM).
- A received estimate on how well the mote can hear neighbour motes.

The received estimate value is based on monitoring the sequence numbers of the received messages from the NM. For each link, the MT cost is estimated by the inverse of the product of link qualities in the forward (SendQuality) and backward (RecieveQuality) directions[7]. The link's cost to its parent or the Minimum Transmission cost is written as

```
For each sensor node in the list
For each sink node
```

{

Shortest path is calculated for each sensor node to sink node.

Choose the sink node as a root of the MDT which has shortest path among the all paths to several links

Select the minimal  $V_{min}$  as a K-PMDT  $V_{min}$  {

Base Station mote serves two purposes:

• It acts as the Gateway between the Mote Tier and Server Tier. The base station communicates with other motes over the radio and with the server using serial communication. forms the network and directs all data messages from the Motes to itself. The base station Mote is always identified as "node 0" in a single base station system.

#### **Programming and Data Management**

Software: MICAz motes could be programmed with TinyOS, an open source, object-oriented, event-driven operating system developed by the UC Berkeley [8]. These sensor nodes were programmed with TinyOS before deployment according to application requirement.Each sensor node was programmed to perform time-triggered sampling of their sensors and data transmission. Every 5 minutes the sensor nodes took a temperature reading, a humidity reading and a temperature reading, then transmitted a packet containing the sensor readings to the sink node. The sensor nodes were programmed to be in a sleep state while not sensing or communicating. nesC (nested embedded systems C) is an extension to the C programming language designed to embody the structuring concepts and execution model of TinyOS. The final user may check the system status through graphical user interface (GUI) known as MoteView.

MEMSIC's MoteView software is designed to be the primary interface between a user and a deployed network of wireless sensors. MoteView provides an intuitive user interface to database management along with sensor data visualization and analysis tools. Sensor data can be logged to a database residing on a host PC. MoteView provides the tools to simplify deployment and monitoring. It also makes it easy to connect to a database, to analyse and to graph sensor readings.

The Moteview running on the central PC is developed based on database in Microsoft Visual C++6.0 IDE[10]. It includes three modules: **Data Receive:** The short message is received from serial port and parsed into different data fields according to custom data protocol.

**Data Log:** These data are written into corresponding fields representing environmental parameters in the table of database respectively.

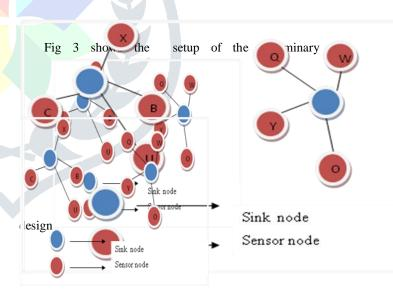
**Data Display:** Historical data are read from database to creating different types of charts or curves, which makes it clear and easy for the administrator to comprehend and analyse sensors data monitored by the monitoring network.

#### RESULTS

In order to analyse and optimize system performance, we have conducted some rudimental experiments. This section will show some experiments results.

**Sensors Data:** The monitoring network was installed in our demo farm. Temporal and spatial variations in temperature, are measured continually and sent to the central PC located in farm base station. Figure 5 shows the temperature and humidity data of a node placed in a farm.

Figure 6 shows the tempperature content value of the node placed in the farm.



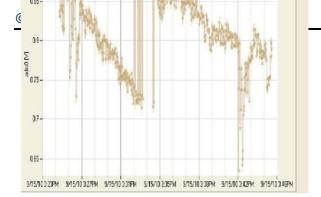


Fig. 4: Output showing the object nearing farm using MoteView



Fig. 5: Output form in VB Dotnet showing the SMS alert sent to the mobile

#### www.jetir.org (ISSN-2349-5162)

Also we have completed the mobile alert part with the help of vb dotnet coding. The temperature value obtained from the sensor is collected by the base station node and reported to the PC attached to it via RS232. The PC is programmed with our monitoring software in VB dotnetwhich automates the alert message to farmer when the soil pH value is above the threshold. Thus the soil pH value is messaged to farmer as SMS alert using GSM modem connected to the PC. AT commands are used in the VB coding to automate the SMS alert part. Figure 8 shows the output of VB alert part. In this figure as the soil pH value is above DF the SMS alert is sent to farmer's mobile.

In the next phase we have planned to do the sensing actuating part having the clustered architecture which in turn takes the criteria of AOT (Arrival of time) and TOA(Time of Arriaval) and RSS(Received Signal Strength). As our future enhancement we have planned to take into consideration the Tracking the objects techniques clubbed with clustering technology.

#### CONCLUSION

In this paper, we proposed real-deployment of WSN based detection and alert system which is designed and implemented to realize modern Intrusion detection system. End Users can tailor the mote operation to a variety of experimental setups, which will allow agriculturist to reliably collect data from locations previously inaccessible on a micro measurement scale [8]. Such a system can be easily installed and maintained. This paper successfully applies the wireless sensor networks on proper agricultural fields by investigating Intrusion detection. The complete real-time environment information is successful in allocating various ports or hosts to different attackers and thus the Intrusion Detection System correlate the captured packets and alert the entire the sensor network system.

## REFERENCES

- Yu-Chen Kuo and Shih-Chieh Lin, "A Fast Sensor Relocation Algorithm in Wireless Sensor Networks", World Academy of Science, Engineering and Technology, 2009
- 2. Wint Yi Poe and Jens B. Schmitt. "Self-Organized Sink Placement in Large-Scale Wireless Sensor Networks", 2010.
- Xu Xu and Weifa Liang, "Placing Optimal Number of Sinks in Sensor Networks for Network Lifetime Maximization", IEEE, 2011.
- Hui Zhou, Dongliang Qing, Xiaomei Zhang, Honglin Yuan, and Chen Xu, "AMultiple-Dimensional Tree Routing Protocol for Multisink Wireless Sensor Networks Based on Ant Colony Optimization", Hindawi Publishing Corporation International Journal of Distributed Sensor Networks, 2014.
- L. Friedmann and L. Boukhatem, "Efcient Multisink Relocation inWireless Sensor Networks", IEEE, 2007.

- [3] S. R. Chourey ,P. A. AmaleN. B. Bhawarkar, "IOT Based Wireless Sensor Network for Preventionof Crops from Wild Animals", IJECSCSE, ISSN: 2277-9477.[4] 2018
- Nagaraju Andavarapu1\* and Valli Kumari Vatsavayi2, "Wild-Animal Recognition in AgricultureFarms Using W-COHOG for Agro-Security", IJCIR -ISSN 0973-1873 Volume 13, Number 9(2017), pp. 2247-2257[5]
- 8. Pooja G and Mohmad Umair Bagali, "A Smart Farmland Using Raspberry Pi Crop
- VandalisationPrevention and Intrusion Detection System", IJARIIE-ISSN (O)-2395-4396, Vol-1 Issue-5 2016[6]
- Nagaraju Andavarapu1\* and Valli Kumari Vatsavayi2, "Wild-Animal Recognition in AgricultureFarms Using W-COHOG for Agro-Security", IJCIR -ISSN 0973-1873 Volume 13, Number 9(2017), pp. 2247-225