Rainfall Rate Prediction Based on ArtificialNeural Networks

Kavyashree N¹ Gowrimanohara A² Yuvalakshmi C.K³

¹Asst Professor of Dr AIT, Dept of MCA, Bangalore

Abstract

Artificial neural community is the aspect of synthetic intelligence that is supposed to simulate the functioning of a human brain. In this paper, we gift a version for precipitation fee assumption 30 seconds in advance of agenda the use of a phony neural affiliation. The resultant predicted precipitation fee could then have the choice for use in selecting a fittings haze countermeasures, for instances, automatic guiding principle plan proper on time, to preserve the piece botch fee (BER) at the affiliation internal appropriate tiers to permit constant motion ofdata at the affiliation for the duration of a hurricane event. The technique used on this paper is plan confirmation technique that considers recorded precipitation fee plans over Durban (29.8587°S, 31.0218°E). The resultant conjecture version is discovered toanticipate a non permanent hurricane fee whilst given 3 nearby chronicled deluge rates. For our version endorsement, bumble exam thru root imply square (RMSE) method on our gauge version consequences display that resultant mix-ups exist in commendable traits at distinct hurricane activities internal distinct precipitation frameworks.

Keywords: Back proliferation neural organization, precipitation fee, downpour occasion, precipitation fee forecast, Monsoon rainfall, prediction, synthetic neural community.

1. Introduction

With the penetration of the general communications industry into the 5G field, millimeter wave is the best way to achieve ultrahigh speed and massive data. As you can see, the network traffic in 2018 is mapped to 1.6 zeta bytes (ZB). In order to meet the interest in wider restrictions on information movement, you can choose to use a communication channel using electromagnetic waves, which is easier to be recognized by multiple circles. The thing is, the power failure interface and the power failure signal flood are reduced. This should not be considered when working with the Radio Association to handle these higher-level duplicate collections. Various lighting technologies have been used in the past to ensure that channels are provided to customers under various channel conditions. After a period of time, it uses a selective traffic channel to return to the broadcaster to indicate status. o If the action channel involves situations such as reordering and power control, the information flag can be dimmed backwards and then lost in terms of reliability. Then, we need to predict the future state of the association, assuming that the accompanying reasonable operation will bring the greatest potential benefit from the point failure rate of continuous data transmission requests that hinder

This article introduces a sophisticated modeling technique based on the development of measurement techniques that can predict precipitation rates in advance. The reduction that occurs due to the expected precipitation intensity is used to select a suitable asymptotic balance method, so that the precipitation rate can be detected. Announce the ideas of associations and organizations. This article is an introduction to the territory, followed by a summary of the composition. There is a neural connection as a device, and then the neural connection with reverse proliferation is discussed. The rest of this article is structured as follows: Section 2 Literature review Section 3 Artificial neural network tools, Section 4, Existing systems, Section 5, we will implement the proposed system, Section 6, Simulating precipitation rate prediction, Section 7 Section, Needs Analysis, Section 8.Section 9 data collection and preprocessing,the network provide the conclusionofSection10

2. Literature review

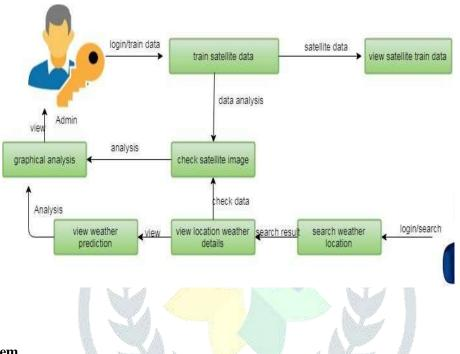
A large number of studies on improper neural tissue expected precipitation rely heavily on weekly, monthly and annual precipitation forecasts, with emphasis on meteorology and water. Use pseudonervous tissue to estimate two-dimensional precipitation one hour in advance. Although his work did not yield overwhelming results, it expanded our understanding of using artificial neural tissue (ANN) to study complex geophysical circuits. In 1995, Michaelides used neural tissue to estimate missing precipitation information. This expectation is based on the perception of daily rainfall in neighboring settlements. In another review article, Christodoulou et al. They tested a pseudo-neural tissue to predict rainfall based on weather radar data. They used two AI classifiers, a self-study guide (SOM) and an actual KNearest Neighbor (KNN) classifier, using radar information as input for neural monsoon and tissue. The normal margin of error for expected rainfall is 23%. According to their comments, Nayak et al. He found that despite the differences in neural tissues, subsequent reproductive tissues can provide better results than hypotheses that rely on deposition.

3. The Artificial Neural Network Tool

Neural Correlation is a promised processor that contains pseudo-neurons as a key part of maintaining details. Neural association can be used for specific applications, including configuration capture, guess allocation, packing, guess/wait, anti-aliasing, and content addressable memory. Almost an indirect miracle, it needs more, such as wrong neural connections. Incorrect neural associations can be organized through targeted or independent learning. In the above strategy, the association receives a large number of information sources and related necessary results, which are also recommended as the center of each cycle. Then differentiate the results and focus on identifying the importance of the errors, and then use these errors to differentiate the correlation stack (downtrend). On the other hand, in autonomous learning, neurological association is good. The summary of the

neural tissue extracted from the data set is the recording unit shown in Figure 1. It is divided into two parts: the unified part g, which represents the added substance, and the power output, which represents the indication of the power of this neuron..... The most famous performance job is sigmoid capacity, which takes advantage of the consistency and distinguishability of erroneous jobs in network deployment. The et (g) and sigmoid combustion work (σ) in Figure 1 are given as,

3.1 Architecture



4. Existing System

As the general communications industry enters the 5G world, millimeter waves are the best way to achieve huge transmission rates and high data rates. In 2018, and the way to meet the higher bandwidth interest is to use Kabanda's electromagnetic waves or other communication channels related to the multi-bit computerized tuning plan in Mary QAM. It cannot be ruled out that operating radio communications in these groups with higher repeatability (above 10 GHz) may be restricted. In the past, some facilitating techniques were used to ensure that the client can use the channel under various channel conditions. These adjustment strategies include spatial diversity, repeatability, performance control, and universal coding balance (ACM). These techniques filter the signal strength of the connection and then use selective criticism channels back to the broadcaster to map the channel state in order to affect activity in the same way as multiple repetitions and control strengths.Proposed System

5. Proposed system

Neural tissue is a rare processor that contains ghost neurons as an important control component. Neural tissue can be used for a variety of applications, including project characterization, performance evaluation, grouping, waiting/waiting, expansion, and content addressable storage. No wonder, a more amazing and incalculable technique is needed to meet your expectations, just like a fake nerve tissue can be prepared through guided learning or without assistance. In the above strategy, the organization will receive multiple sources of information and related expected results, also known as the focus of each focus. Therefore, rewards are antagonistic, and the method of securing the sphere of influence of the evil and then the method used to change the organization is negative. On the other hand, in independent learning, neural tissue can extract hypotheses from it. Then use the expected precipitation limit to select the appropriate advanced settings. A strategy to ensure connection availability and the type of management advertised.Modling of predicition of rainfall rate based on artificial network

© 2021 JETIR July 2021, Volume 8, Issue 7

6. Modling of predicition of rainfall rate based on artificial network

6.1 K-means Clustering Algorithm

K-Means Clustering is a vector quantization strategy, which was originally based on signal processing and formed the focus of group research in information mining. When k-means is grouped, n perceptions are divided into k-groups, and each perception occurs in the group with the closest mean value, which is filled as a group model. This is to divide the information space into Voronoi units. This problem is computationally problematic (hard NP); however, there are some effective heuristics that are widely used and quickly conform to the neighborhood ideal. They are generally similar to the iterative refinement method used by the emerging Qimples and Gaussian combinations to calculate the hypothetical gain of the Gaussian loop combination. Among them, grouping is used to display information; however, k-means clustering usually reveals groups with equivalent spatial degrees, and it is assumed that reinforcement tools allow groups to have different shapes. k means because of the letter k in the name. The nearest neighbor classifier 1 can be applied to the group position obtained using kmeans to classify the information as the current group. It is also called the next focus classifier.

6.2Image Processing Techniques:

The fundamental meaning of picture handling alludes to preparing of computerized picture, i.e eliminating the clamor and any sort of inconsistencies present in a picture utilizing the advanced PC. The clamor or anomaly may crawl into the picture either during its development

during change and so forth For numerical examination, a picture might be characterized as atwo dimensional capacity f(x,y) where x and y arespatial (plane) arranges, and the sufficiency of f atany pair of directions (x, y) is known as the force of dark level of the picture by then. At the point when x, y, and the force upsides of f are for the most part limited, discrete amounts, we consider the picture an advanced picture. It is vital that an advanced picture is made out of a limited number of components, every one of which has a specific area and worth. These components are called picture components, picture components, pels, and pixels. Pixel is the most generally utilized term to mean the components of an advanced picture.

6.3 Modules

There are three modules can be isolated here forthis undertaking they are recorded as under earth are:

- Train Satellite Data
- View Location Weather Details
- Weather Prediction Details
- Graphical examination

From the over four modules, project is carried sack of discriminative words are accomplished.

a. Train Satellite Data:

In addition to the complexity of satellite information, administrators can transmit information without specific circumstances. In particular, he can be responsible for compiling large amounts of information for all purposes and purposes. It is possible in this module. The customer has the right to view the information, but in order not to change the information on the Internet, the customer may need to receive the information.

b. View Location Weather Details:

The resultant predicted precipitation charge might then be capable of be applied in figuring out a appropriate blur countermeasure, for example, superior tweak plot early, to maintain the piece mistake charge (BER) on the relationship inner good enough ranges topermit regular development of facts on the relationship for the duration of a downpour occasion. The method applied on this paper is layout acknowledgment approach that considers verifiable precipitation charge designs over Durban (29.8587°S, 31.0218°E). The resultant forecast version is located to foresee a brief time period downpour charge whilst given 3 adjacent authentic.Weather Prediction Details:

It is essential that a automatic photograph is created from a restricted wide variety of additives, each one in every of which has a selected vicinity and worth. These additives are known as photograph additives, photograph additives, and pixels. Pixel is the maximum extensively applied time period to intend the additives of a automatic photograph Weather expectation

c. Graphical analysis:

The graph evaluation is carried out via way of means of the values taken from the end result evaluation element and it is able to be analyzed via way of means of the graphical representations. Such as line chart right here on this project.labeled via way of means of the okay method clustering set of rules primarily based totally at the a few scenarios. The information may be cluster with different factors to be able to get information properly. The okay-method clustering set of rules is implemented at the huge scale information to get admission to the info in ideal manner

Regime	Range	Training
	[mm/h]	events


© 2021 JETIR July 2021, Volume 8, Issue 7

7. Requirement Analysis

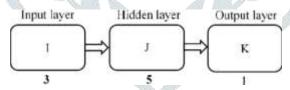
The venture included breaking down the plan of not many applications in order to make the application more clients amicable. To do as such, it was truly imperative to keep the routes from one screen to the next all around requested and simultaneously decreasing the measure of composing the client needs to do. To make the application more open, the program adaptation must be picked so it is viable with a large portion of the Browsers.

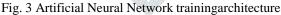
8. Data Collection and Pre-Processing

The data used in this study comes from the measured values of the Joss Waldvögel (JW) disdrometer RD80. The collision disdrometer has a collection area of 0.005 m2 and can divide raindrops into 20 channels. The average raindrop diameter is 0.359 mm to 5.373 mm. ... The measuring device is installed on the roof of the University of Electrical Engineering and Electronics.



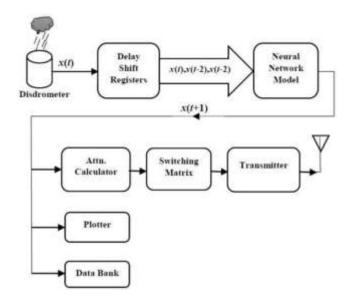
KwaZulu Natal, Durban and the information utilized was gathered for a long time from 2013 to 2016 with atesting season of 30 seconds. The arrangement of the estimation hardware is as demonstrated in Fig. 2.

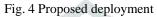




9. Network Deployment

The model we created in Section V is proposed to reduce the scouring rainfall in satellite communications at sites close to satellite communications. The square diagram for the proposed application is shown in Figure 4. In this figure, the expected rainfall information can be used to determine the options in the advanced correction plan, which will be modified at any point, as shown in Figure 4. The expected rainfall rate is used to determine the explicit necking, and finally the link reduction Attenuation is taken into account in the adder to ensure that the expected connection is reduced 30 seconds in advance. A suitable information transmission coordination plan. Plotting during showers reduces the BER on the link and ensures that the link is always maintained. According to Figure 7 and Table I, a higher-level Mary conspiracy, such as B. 256 QAM, is active in clear skies and showers to provide higher data rates. , which isFurthermore, the anticipated precipitation rate at time (t + 1) can be coordinated to a plotter for visual review or to a capacity information bankfor future reference.





10.Conclusion

Utilizing three past precipitation rates in the time frame seconds from time (t-2) to time (t), the neural organization based precipitationexpectation model created in this investigation was effective in foreseeing a precipitation rate 30 seconds early in a sliding window design. Blunder investigation utilizing RMSE esteems as low as 0.1542 for a shower precipitation occasion were acknowledged and this affirms that the back propagation neural organization can be prepared and used to foresee precipitation rates for assessment of downpour blur weakening on an earth-satellite connection.

References

[1] DLemiliani., L. Luini, and C. Capsoni, "Analysis and Parameterization of Methods for Converting Cumulative Rainfall Intensity Distribution from Various Integration Times of One Minute", IEEE Journal of Antennas and Propagation, Vol. 51, No. 3, p. 7084, 2009.

[2] Ridwan, Wanie M., et al. Rain prediction model using machine learning method: Take Terengganu, Malaysia as an example. Ain Shams Engineering Journal 12.2 (2021): 16511 663.

[3] Gamman, AR and others: "Using artificial neural networks and traditional models for traffic prediction." Alexander Engineering Journal 50.4 (2011): 345 350.

[4] Suparta , Wayan and Azizan Abu Samah. The ANFIS time series method was used to predict the precipitation of in South Tangerang, Indonesia. Geodesy and Geodynamics 11.6 (2020): 411417.

[5] Mao, Gan Quan, etc. "Comprehensive comparison of artificial neural networks and short-term memory networks for rainwater runoff simulation." Geophysics and Chemistry, A/B/C Part 123 (2021): 103026.

[6] TSRappaport, "Millimeter Wave Wireless Communications: The Renaissance of Computing and Communications",

[7] Namil Chung and Suntae Hwan. "Using artificial neural networks (ANN) to predict the number of mosquitoes in urban areas." Umweltinformatik 36 (2016): 172 180

[8] Elsafi, Sulafa Hag. Artificial Neural Network (ANN) for flood forecasting at Donggola Station on the Nile River in Sudan. Alexandria Engineering Journal 53.3 (2014): 65566

[9] Chen, Chen et al. "A neural convolutional network for flood prediction in smart cities based on the Internet of Things." Computer Networks 186 (2021): 107744,

[10] Mi , Chunqiao et al. "Using artificial neural networks to predict the cumulative temperature of the growing season." Mathematical and computer modeling 51.1112 (2010): 14531460.

[11] Benmahjub, Khalida, Zohra Amer and Meena Bulifa. "Tizi Ouzou (Algeria) Precipitation Delayed Neural Network Prediction". Energy Program 36 (2013): 11381146.

[12] [12] Ellafi, Murad A., Linda K. Dix and Robert W. Simmons. "The application of artificial neural networks in the design of underground drainage systems in Libyan agricultural projects." Journal of Hydrology: Regional Studies, 35 (2021): 100832.

© 2021 JETIR July 2021, Volume 8, Issue 7

[13] [13] Selbesoglu, Mahmut Oguz. "Using an artificial neural network model based on weather and GNSS data to predict tropospheric wet delay." Engineering Science and Technology, International Journal 23.5 (2020): 967972.

[14] [14] Feng, Lihua and Weihu Hong. "About artificial neural networks Hydrological calculations." Applied Mathematics Letters 21.5 (2008): 45

