JETIR.ORG JETIR.ORG JETIR JDURNAL OF EMERGING TECHNOLOGIES AND INNOVATIVE RESEARCH (JETIR) An International Scholarly Open Access, Peer-reviewed, Refereed Journal

Identification Of Road Deterioration EntitiesUsing IOT For Better Navigation

Amartya Sengar Department of Computer Science and Engineering Sharda University Greater Noida, India <u>Amartyasengar07@gmail.com</u>

Akhilesh Singh Department of Computer Science and Engineering Sharda University Greater Noida, India <u>akhilesh.singh1@sharda.ac.in</u>

Abstract— This project proposes a novel IoT-based system for speedy identification of road hazards, with an emphasis on potholes and speed bumps, in response to the growing concern about traffic safety. The system employs an Arduino Uno microcontroller, an accelerometer, an ultrasonic sensor, a motor controller, a 12V rechargeable battery, a buzzer, a motor, a GPS module, and a GSM module to create an insolent and networked traffic safety framework. An ultrasonic sensor monitors the depth of road abnormalities, allowing potholes to be correctly identified. Furthermore, the accelerometer measures variations in speed by detecting rapid acceleration changes. The Arduino Uno processes the data and generates the appropriate replies. The driver-controlled engine emulates the response of the vehicle's suspension and offers the driver real-time input on speed differentials and bumps. In addition, a bell is sounded to alert the driver, raising his total safety awareness. Integrated GPS and GSM modules provide access to a central server for data storage and processing. When a traffic danger is recognized, the system uses the GPS module's precise position coordinates to transmit real-time SMS messages to the designated emergency relay. In addition, the system has a navigation mission that assists the driver in avoiding potential hazards, making the ride more comfortable and safe. The 12 V rechargeable battery ensures system autonomy and uninterrupted operation, thus it is employed in a variety of settings. In addition to enhancing traffic safety, the forward approach encourages the improvement of current traffic systems to enhance traffic management and driver aid by detecting potholes and controlling speeds.

Keywords: Pothole and hump detection using GPS, Arduino, Ultrasonic Sensor, Accelerometer, Motor Driver, GSM, Navigation, and Real-time Communication.

I. INTRODUCTION

Progress is critical, particularly in addressing the rising issues with transportation infrastructure, which governs traffic management and road conditions. The idea is to identify bumps and abnormalities without using typical camera-based approaches. We increase traffic safety at a minimal cost by using an Arduino Uno microcontroller, accelerometer, ultrasonic sensor, motor controller, 12V rechargeable battery, buzzer, and motor.

Today, we leverage smart technology to enhance travel

Afnan Mushtaq Department of Computer Science and Engineering Sharda University Greater Noida, India <u>2020001478.afnan@ug.sharda.ac.in</u>

Afreen Bashir Department of Computer Science and Engineering Sharda University Greater Noida, India 2020001477.afreen@ug.sharda.ac.in

and transportation. safety Consider adding road sensors to detect hazards like cracks or potholes. These sensors give real-time information, continuously monitor road conditions, and communicate data. To an arrogant system. This technology uses powerful technologies to estimate the extent of road damage. This data is seamlessly incorporated into our navigation systems, producing realtime alerts while driving and recommending other routes. Ensuring a safe and stress-free journey feels like a helpful buddy. This technology not only benefits consumers but also saves the government money by enabling early road repairs and improving our overall travel experience. This paper outlines the notion of a forward-integrated road safety system and emphasizes the significance of taking into account road dangers as well as the potential of the Internet of Things to maintain efficient monitoring and response techniques. The subsequent sections go into the aspects of the solution and describe in detail how it might improve road safety in various scenarios by examining the system architecture, components, ability, and test results.

II. LITERATURE SURVEY

Sena et al. (2021) presented the paper "Design and Implementation of Real-time Hole Detection Using a Convolutional Neural Network in a Smart IoT Environment" at the 2021 International Electronics Symposium (IES). The study employs Convolutional Neural Networks (CNN) to discover gaps in real-time IoT smart environments. Using IoT sensors, the system claims to find potholes effectively and rapidly, hence improving road safety and maintenance.[1]Kalambur et al. (2021) contributed to the field with their work "Sensor-Based Pothole Detection System", which was presented at the 2021 IEEE International Conference on Cloud Computing in Emerging Markets (CCEM). This study will likely look at the usage of sensor technology to detect potholes. Sensor-based systems offer a valuable method. To identify road effects such as potholes and offer real-time information to maintain roads effectively. [2] Bojan's work "Pothole Detection and Inter-Vehicle Communication" was delivered at the IEEE International Conference on

Vehicle Electronics and Safety. It focuses on the integration of pothole-detecting devices into vehicle-tovehicle communications. That concept envisions a system in which cars share road information with nearby vehicles, thereby enhancing traffic safety through collaboration.[3]Ping et al. (2020) discussed "A Deep Learning Approach for Street Hole Detection" at the 2020 IEEE 6th International Conference on Big Data Services and Applications. The work is expected to yield a novel deep-learning model or approach for identifying potholes in pavement. Deep learning methods have demonstrated strong performance in several computer vision applications, including object identification, thus being used for hole detection.[4] Karuppuswamy et al. presented "Simulated pothole detection and avoidance in autonomous vehicle navigation in an unstructured environment" at the Insolent Robots and Computer Vision

www.jetir.org(ISSN-2349-5162)

XIX: Algorithms, Techniques, and Active Vision conference in 2000. This study looks into the challenges of autonomous vehicle navigation in places with unstructured road characteristics, including simulated potholes. It most likely proposes ways for detecting and avoiding holes while navigating safely.[5]Mednis et al. (2011) discussed "Real-time pothole detection using Android smartphones with accelerometers" at the 2011 International Conference on Distributed Computing in Sensor Systems and Workshops (DCOSS) in Barcelona, Spain. Their research focuses on leveraging Android phones' accelerometers to identify potholes in real-time. The forward system provides a low-cost solution that makes use of sensors included in mobile phones. pothole detecting system that might encourage more regular data gathering for road upkeep.[6]

Reference	Year	Authors	Forward Architecture
[11]	2017	Kalambur et al.	Automated pixel-level crack detection on 3D asphalt surfaces. Using a Deep Learning Network
[12]	2014	Viswanathan Manicchatty Bojan	Pothole detection and inter- vehicle communication
[13]	2014	Ping et al.	An effective system for pothole identification using stereo vision.
[14]	2011	Karuppuswamy et al.	Laser imaging is used to identify and assess the severity of pavement potholes.
[15]	2013	Mednis et al.	Practical and secure communication for integrating wireless sensor networks into the Internet of Things
[16]	2001	Lin & Liu	An ultrasonic sensor for measuring distance in automobile applications.
[17]	2013	Cha et al.	Metrology and visualization of potholes with the Microsoft Kinect sensor

III. OVERVIEW OF SYSTEM

The forward system takes a thorough approach to increasing road safety by identifying potholes, aiding with navigation, and enabling real-time communication. It detects potholes and speed changes using a variety of sensors, including accelerometers and ultrasonic sensors, which measure distance from the road surface and incorrectly identify abrupt fluctuations in vehicle acceleration. The Arduino microcontroller serves as the core device for sorting data from these sensors and running algorithms to provide results. GPS integration allows for smart navigation and real-time tracking of vehicle position. It has driver-controlled actuators that may modify the vehicle's suspension or notify the driver of potholes. The system employs GSM modules for real-time communication, enabling the vehicle to send alerts or warnings to the central server to facilitate communication

with other cars or emergency services.

Navigation algorithms guarantee that road conditions are taken into account while selecting a route, allowing you to avoid potholes and travel safely. This technology improves road safety practices by proactively addressing traffic issues and supporting adaptive solutions.

IV. SPECIFICATION OF HARDWARE ANDSOFTWARE

- A. Hardware Details:
- Arduino Uno microcontroller: The Arduino Uno microcontroller is tasked with reading, manipulating, and producing controls by gathering data to generate device outputs based on the data acquired by the sensors. A versatile, user-friendly, simple-to-use, and inexpensive Arduino Uno with the most beginner-friendly capabilities

for electronic projects.

- Ultrasonic Sensor: The ultrasonic sensor detects the distance between the automobile and the road surface. It would be easy to determine. The position of the fault and potholes on the route. The time it takes for a sound wave to be released, reflected off the road surface, and then returned to the targeted ultrasonic sensor's surface. The time is proportional to the return wavelength of the sound wave difference between the vehicle and the road, as well as the vehicle and the road surface.
- Accelerometer: This device is installed in the car to cause significant and quick differences. This sensor detects road imperfections such as potholes. For example, an accelerometer detects an abrupt reduction in acceleration, such as when an automobile collides with a pothole.
- 12V rechargeable battery: it serves as a portable power supply, ensuring that the system operates continuously throughout time.
- Buzzer: When the motorist detects holes or bumps in the road, the ringer of the gadget emits an unpleasant sound. This is incredibly beneficial since it informs drivers of impending danger.
- GPS: The GPS module is an essential component of all navigation systems, acquiring an exact position from impacts not only altitude, latitude, and longitude, but also low frequency, direction, and speed. This indicates that the most recent information is moving since there is a steady flow of information into and out of the automobile with each movement. This is critical for dynamic navigation, location-based services, and road safety since it allows for the rapid identification of hazards such as potholes.
- GSM module: The GSM module is the system's communication gateway, allowing for simple data interchange between the car and the rest of the world. If sensors or other detecting devices detect a hole, the system activates and sends an alarm via a specially developed GSM module. It sends fast updates about critical parameters like hole location and grade. The system then has to be created to inform the proper persons or emergency personnel to obtain help or answer the phone as quickly as possible.

Details of the software:

- Arduino IDE: The Arduino IDE is a programming tool that is compatible with the Arduino integrated improvement environment. The firmware design detects environmental conditions, reports to other system modules, and controls suitable system tasks, making proper interaction with other system components easier. The Arduino programming language is based on Wiring and C.
- C Embedded Programming: C Embedded Programming is a popular language for programming embedded and integrated devices on the Arduino platform. These are languages that offer extremely low-level control and may be required for real-time applications.
- Computer programmers for navigation Computer programmers for navigation: Systems can use classical navigation. The system may be used for routing and guiding, Fis Udo Tools, Navigation, etc.

V. METHODOLOGY

A. Hardware Implementation:

The "Pothole Detection, Shock Detection, and Navigation" project necessitates the careful integration of hardware components and computational technologies to increase traffic safety and navigation accuracy. Many hardware components, including motors, buzzers, acceleration sensors, and ultrasonic sensors, are attached to the Arduino Uno. These components are necessary to identify road abnormalities and ensure precise movement. Using a 12V rechargeable battery as a power source, the system is independent of ongoing electrical connections, increasing its flexibility and utility.

Calibration is a key step in ensuring the accuracy of distance measurements using accelerometers and ultrasonic sensors. The system can correctly detect potholes and other road dangers by adjusting sensor settings to match predicted values to reality. After these components are calibrated and fitted to the system, allowing for precise distance measurement and hole identification. Calibration is a key step in ensuring the accuracy of distance measurements using accelerometers and ultrasonic sensors. The system can correctly detect potholes and other road dangers by adjusting sensor settings to match predicted values to reality. After calibration, these components are linked to the system, allowing for precise distance measurement and hole identification.

Moving on to the hole-detecting system, the data from the ultrasonic sensors is analyzed using an Arduino Uno. By analyzing quick variations in distance data, the system can correctly detect genuine potholes, enhancing overall accuracy. The research also includes processing speedometer data from automobiles, with an emphasis on analyzing acceleration patterns to discover abnormalities. Indicate potholes. This processed data is then integrated with system missions, which provide drivers with timely alerts about potential road risks.

B. Software Implementation:

1. Overview:

Software implementation is crucial in pothole detection, gutter detection, and navigation projects because it allows data from many sensors and components to be combined to increase road safety and navigation accuracy.

Accelerometers, which measure acceleration in three dimensions, are useful instruments for detecting variations in speed and direction. The accelerometer detects threedimensional dynamic motion by analyzing edge motions and acceleration data. This information is required to correctly identify potholes and other road imperfections.

Missioning of the Accelerometer Sensor :

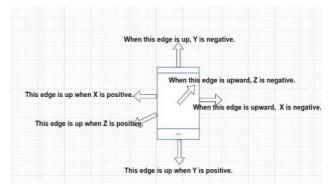


Fig. 1. Working of the Accelerometer

The integration of data from accelerometers and ultrasonic sensors is critical. The technology may accurately identify potholes by integrating distance data from ultrasonic sensors and acceleration data from accelerometers, therefore enhancing road condition evaluation and navigation.

www.jetir.org(ISSN-2349-5162)

The warning system increases driving safety by providing timely alerts. An incorporated audible signal alerts the driver to the presence of potholes, while the messaging system sends real-time notifications of road conditions to specified receivers. These systems work together to keep drivers informed and prepared to drive safely.

The integration of engine management with the navigation system enables the automobile to dynamically adjust to road conditions, modify suspension mechanisms, and notify the driver when required. Furthermore, variations in the navigation system adjust for recognized potholes and offer alternative paths around them. The user interface is intended to be clear and comprehensible. information about potholes and recommended routes, helping drivers to make more educated navigation choices. In general, the project's software implementation incorporates data from several sensors and components to improve traffic safety, navigation accuracy, and overall driving performance. Style Experience The system offers drivers with real-time information and notifications, making them safer and more comfortable while driving. The flowchart in Fig. 2 below depicts the project's general operation.

2. Flowchart:

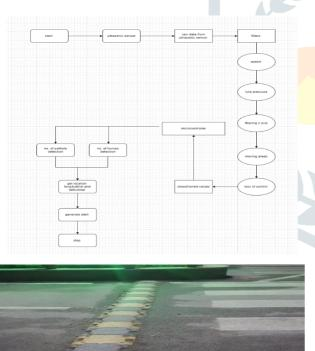




Fig. 2. Flow Diagram *C. Algorithm Used:*

The threshold algorithm, which is used in pothole detection, navigation, and messaging systems, detects road irregularities like bumps and potholes by assigning certain threshold values to sensor data. To identify potholes, ultrasonic sensors continually assess the distance between the automobile and the road surface, and if this distance is less than a specified threshold, indicating a considerable dip in the road surface, the system identifies the pothole. Similarly, the condition detection algorithm establishes a threshold for detecting an increase in the road surface level, which signals the existence of a bump. By comparing current distance measurements to historical

www.jetir.org(ISSN-2349-5162)

data, the system validates the presence of potholes or bumps, eliminating false positives produced by crossing obstacles or road surface variances. In the navigation part, the algorithm incorporates information about potholes and bumps into route planning, avoiding routes with frequent abnormalities to facilitate driving. It automatically changes routes in real time to actual road conditions and provides drivers with alternate routes to avoid potential hazards. In addition, When shocks or effects are detected, the communication system sends messages to designated recipients that include pertinent information. This threshold-based strategy increases traffic safety and navigation accuracy

V1. RESULTS AND DISCUSSION A. Using an Arduino to identify potholes:



Fig.3 Pothole Detection

Fig. 3 depicts an application of a hole-detecting device. The technology is crucial for identifying and correcting potholes since it can detect holes as deep as 14 centimeters. According to the source instructions, the gadget operates in a threshold mode, meaning it does not detect holes unless they fall below a specific level. Following that, road maintenance and other safeguards are implemented. This alerts the operator about potholes of this depth, lowering the risk of vehicle damage or accidents. The availability of Fig. 3 emphasizes all efforts associated with road safety and infrastructure upkeep. Fig. 3 depicts the device's functioning principle. This graphic so provides consumers with a better understanding of how the gadget operates, hence improving road safety and infrastructure protection. Overall, there is an opportunity for a pothole detection system that employs, among other things, an Arduinobased critical depth threshold to allow the same devices to proactively identify potholes and offer timely notice for necessary road maintenance. This is a way that ensures less damage to automobiles, reduces the likelihood of future accidents caused by them, and ensures safety for everyone on the road. Fig. 3 shows a visual picture of how the gadget works and how it might improve road safety. and infrastructure upkeep.

B. Hump detection using Arduino:

Fig.4 Hump Detection

Fig. 4 depicts the impact of the tool's longitudinal elevation angle relative to the x, y, and z axes as it drives a hole into anything. Possible sources of bumps include variations in the device's location when it passes over holes in the road. The gadget detects and notifies commuters based on axis fluctuations around the x, y, and z axes. The gadget collects sensor data to identify road imperfections. This increases user awareness and security. Fig. 4 shows a live illustration of how the gadget identifies and cautions about traffic irregularities. The book provides a solid argument for the need to consider longitude angles. To examine and report roadside deviations. The graphic depicts the critical steps required for repairs and efforts to provide smooth and safe traffic conditions. The system

e555

ensures the user's safety through analysis using the data gathered in this manner as well as the sensor data, because everyone is prepared to recognize the unevenness of the road surface with the assistance of the sign. The system identifies irregularities and depressions by measuring oscillations in the x, y, and z axes caused by variances in the device's longitudinal angle. As indicated in the schematic in Fig. 4, the functioning of the device lays a high focus on longitudinal angular loads, which are employed to simplify its operation, identify and notify road irregularities, and secure a safe, prompt response and remedial actions. safer methods.

C. Messaging:

Pothole Detection pot hole detected pot hole detected ** No characters receiv GPS: check wiring ** pot hole detected http://maps.google.com/maps?q= loc:28.479068,77.500274 pot hole detected http://maps.google.com/maps?q= loc:28.479148,77.500289 Hump detected /maps?q= http://maps.google.com loc:28.479179,77.500167 Text (Jio 4G) Ð R (---Fig.5 Messaging

This subsystem focuses on inter-system communication. If it collides with or passes through a hole, the device will notify the user with the message "Hole detected at [location]" or "Hole detected at [location]." Finish the text. If no pits or bumps are found, the message "Hole not detected" or "Dimple not detected" appears. Real-time notifications and communications ensure that consumers do not miss any road conditions. Drivers can alter their emotions and behavior to information in the form of messages warning them of road hazards, reducing the chance of accidents or damage. Ideally, it's about encouraging a culture of careful, informed driving and technology use. to make our roads safer far before the public roads do.

In this sense, the message system is not as vital as increasing awareness. to the position of drivers, but also the promotion of safe driving behaviors. Painful features and specific placements of bumps or dimples provide someone with a reason to decide successfully. This realtime information makes the driving community accountable and proactive in dealing with road dangers, hence boosting overall road safety.

It simply helps offer fast information to customers when a bump or pothole is identified. In addition, it gives exact information such as the geographic location where these road deviations are identified, therefore offering the opportunity for drivers to adjust their conduct based on these warnings. It promotes awareness.

D. Navigation:



The Figure below clearly demonstrates how the unique technology works effectively with Google Maps to detect bumps, potholes, and other risks that might jeopardize trip safety.

The method is particularly effective when strategic notifications are sent via Google Maps to assist a driver in avoiding bumps or holes in the roadway. For example, the graphic in Fig. 6 can illustrate the preceding information. "Road Hazards" are presented immediately on the map interface, which is a unique feature that substantially improves decision-making and travel safety.

This is all owing to the high degree of user awareness generated by Google's intuitive Maps interface and general traffic safety standards. In this situation, the user may readily recognize road hazards with the same notice, allowing them to travel smoothly and safely. With this new feature, drivers and pedestrians may proceed with confidence, knowing that possible hazards are actively occurring and being communicated through the platform.

E.. System integration:




Fig..7 System Integration

The design of our final forward model serves as a benchmark for measuring the smoothness of integration across various ends, beginning with navigation and progressing to message delivery, hole identification, and impact detection. This holistic approach always seeks good communication among various interrelated components, resulting in a coherent, healthy, and missiondriven ecosystem. Before implementation, we conduct rigorous and comprehensive field testing in a variety of circumstances to validate our integrated system. It should give real-world examples that can provide vital information regarding the performance of systems in various circumstances and contribute to possible variances or limits. Our methodology also aims to make as few changes as possible as a result of user input and extensive data collecting. End-to-end holding strength. Then, based

on user feedback and proposals from other parties and authorities, we develop and refine the system's functioning by previously set usability and performance standards and guidelines. Our objective in all working settings would be to provide a system of accuracy, dependability, and customer satisfaction. Complete testing and modifications guarantee that each installed system piece satisfies the criteria and even the desires of the end users, resulting in a more pleasant and dependable environment for navigation and communication throughout everyday operations.

VII. CONCLUSION

In other words, the system secures integrated communications of the pothole detecting system and the navigation system contributes to the user experience and road safety. The integration of accelerometers, ultrasonic sensors, and sophisticated threshold logic allows the system to recognize the existence of a pothole and report it to the driver even while driving. When the real-time alarm system detects a pothole, it offers immediate input to the driver via a sound signal and engine response, allowing the aforementioned vehicle to be swiftly modified not just for traffic safety but also for overall comfort and service life. Also, conFig. the communication system to create a better communication channel; the driver and others are notified of the discovered flaws. Communication aids in the elimination of similar issues for other managers and local government agencies, such as the Tireless Brigade, as well as the overall improvement of infrastructure, which speeds up repair times. This signifies that the new update will consider information concerning holes. Route recommendations improved the navigation system's overall driving experience. New technology helps ensure smooth travel, decreasing the likelihood of automobile damage and associated expenditures by avoiding recognized potholes. The streamlined user interface design, as well as the driver's ability to read route advice and pothole information, enable the driver to make educated judgments. Hardware integration, complicated algorithms, and communication missions all contribute to a full system capable of securing road identification and recommendation.

In summary, a message-based road-detecting system technology is integrated with the navigation system to increase road safety and extend vehicle life. It also attempts to improve the perception of insolent, flexible, user-friendly, and safe transportation systems. Today's smarter and more responsive road infrastructure and technology may be integrated to provide more responsive solutions to management.

REFERENCES

- B. Sena, B. Dewantara, M. Purnomo, M. Zen, S. Hadi, and D. Pramadihanto, 'Design and Implementation of Real-time Pothole Detection using Convolutional Neural Network for IoT Smart Environment', in 2021 International Electronics Symposium (IES),.
- [2] S. Kalambur, D. Sitaram, and S. Rao Kundeti, 'Sensor Based Pothole Detection System', in 2021 IEEE International Conference on Cloud Computing in Emerging Markets (CCEM),.
- [3] U. Viswanathan Manicchatty Bojan, 'Pothole detection and inter-vehicular communication', in *IEEE International Conference on Vehicular Electronics and Safety*,
- [4] P. Ping, X. Yang, and Z. Gao, 'A deep learning approach for street pothole detection', in 2020 IEEE Sixth International Conference on Big Data Computing Service and Applications (BigDataService), Oxford, United Kingdom, 2020.
- [5] J. Karuppuswamy, V. Selvaraj, M. M. Ganesh, and E. L. Hall, 'Detection and avoidance of simulated potholes in autonomous vehicle navigation in an unstructured

environment', in Intelligent Robots and Computer Vision XIX: Algorithms, Techniques, and Active Vision, Boston, MA, 2000.

- [6] A. Mednis, G. Strazdins, R. Zviedris, G. Kanonirs, and L. Selavo, 'Real-time pothole detection using Android smartphones with accelerometers', in 2011 International Conference on Distributed Computing in Sensor Systems and Workshops (DCOSS), Barcelona, Spain, 2011.
- [7] J. Lin and Y. Liu, 'Potholes detection based on SVM in the pavement distress image', in 2010 Ninth International Symposium on Distributed Computing and Applications to Business, Engineering and Science, Hong Kong, China, 2010.
- [8] Y.-J. Cha, W. Choi, and O. Büyüköztürk, 'Deep Learning-Based Crack Damage Detection Using Convolutional Neural Networks', *Comput.-aided Civ. Infrastruct. Eng.*, vol. 32, no. 5, pp. 361–378, May 2017.
- [9] L. Zhang, F. Yang, Y. Daniel Zhang, and Y. J. Zhu, 'Road crack detection using deep convolutional neural network', in 2016 IEEE International Conference on Image Processing (ICIP), Phoenix, AZ, USA, 2016.
- [10] J. Bray, B. Verma, X. Li, and W. He, 'A neural network based technique for automatic classification of road cracks', in *The 2006 IEEE International Joint Conference on Neural Network Proceedings*, Vancouver, BC, Canada, 2006.
 - A. Zhang, C. P. Kelvin, B. Wang, E. Li, and X. Yang, 'Automated Pixel- "Level Pavement Crack Detection on 3D Asphalt Surfaces Using a Deep-Learning Network', *Computer-Aided Civil and Infrastructure Engineering*, vol. 00, pp. 1–15, 2017.
 - S. Hegde, H. Mekali, and G. Varaprasad, 'Pothole detection and inter-vehicular communication', in 2014 IEEE International Conference on Vehicular Electronics and Safety, Hyderabad, India, 2014.
- [13] Z. Zhang, X. Ai, C. K. Chan, and N. Dahnoun, 'An efficient algorithm for pothole detection using stereo vision', in 2014 *IEEE International Conference on Acoustics, Speech and Signal Processing (ICASSP)*, Florence, Italy, 2014.
- [14] X. Yu and E. Salari, 'Pavement pothole detection and severity measurement using laser imaging', in 2011 IEEE INTERNATIONAL CONFERENCE ON ELECTRO/INFORMATION TECHNOLOGY, Mankato, MN, USA, 2011.
 - F. Li and P. Xiong, 'Practical secure communication for integrating wireless sensor networks into the internet of things', *IEEE Sens. J.*, vol. 13, no. 10, pp. 3677–3684, Oct. 2013.
- [16] A. Carullo and M. Parvis, 'An ultrasonic sensor for distance measurement in automotive applications', *IEEE Sens. J.*, vol. 1, no. 2, p. 143, 2001.
- [17] I. Moazzam, K. Kamal, S. Mathavan, S. Usman, and M. Rahman, 'Metrology and visualization of potholes using the Microsoft Kinect sensor', in 16th International IEEE Conference on Intelligent Transportation Systems (ITSC 2013), The Hague, Netherlands, 2013.

[11]

[12]

[15]